SET NO.1

Exam ID.

Candidates must write the Set No. on the title page of the OMR Sheet.

DAV PUBLIC SCHOOLS,ODISHA ZONE –I PA-II EXAMINATION, 2021-22

- Check that this question paper contains 10 printed pages.
- Set number given on the right hand side of the questions paper should be written on the OMR SHEET by the candidate.
- Check that this question paper contains 60 questions.

CLASS – XII SUB: GEOGRAPHY(029)

Time: 90 Minutes Maximum Marks:35

GENERALINSTRUCTIONS

- 1. The Question Paper contains three sections (A, B & C).
- 2. Section A has 24 questions. Attemptany 20 questions.
- 3. Section B has 24 questions. Attempt any 20 questions (Map Section (Q. No. 25-29) is mandatory to attempt).
- 4. Section C has 12 questions. Attempt any 10 questions. (First Part of C Section (Source based has 4questions (Q. No. 49-52) and all need to be attempted).
- 5. All questions carry equal marks.
- 6. There is no negative marking.

SECTION - A

Section – A consists of 24 questions. Attempt any 20 questions from this section. The first attempted 20 questions would be evaluated.

- Q1. Which one of the following statements does not describe Geography?
 - A. An integrative discipline.
 - B. Study of the inter-relationship between humans and environment.
 - C. Subjected to dualism.
 - D. Not relevant in the present time due to the development of technology.

PA-II/GEO-XII/SET-I Page 1 of 10

Q2. Which approach wa A. Determinism	as supported by B. Possibilism		D. Welfare approach.		
Q3. Which one of the fold A. The Atacama C. South-East Asia	llowing is not an	area of the sparse poB. Equatorial RegionD. Polar Regions.	_		
 Q4. Which one of the following is not a fact? A. Human population increased more than ten times during the past 500 years B. Nearly 80 million people are added to the world population each year C. It took 100 years for the population to rise from five billion to six billion D. Population growth is slow in the first stage of demographic transition. 					
Q5. The gathering is pra	actised in:				
A. Amazon BasinC. Hwang Ho Basin		B. Ganga BasinD. Nile Basin			
Q6. Which of the tribes	practice Transh	umance?			
A. Pygmies	B. Red Indians	C. Bakarwals	D. Masai		
Q7. Fazendas are used fo	r growing:				
A. Tea	B. Coffee	C. Cocoa	D. Sugarcane		
Q8. Which among the following statements is/are correct about Human Settlements? 1. A human settlement is defined as a place inhabited more or less permanently.					
•	ent continues in t		be altered, functions may the correct code from the		
A. Only 1	B. only 2	C. Both 1 and 2			
D. Statement 1 is corre	ct . Statement 2 c	orrectly explains stater	ment 1.		
Q9. When was the first H	uman Developm	ent Report published	by the UNDP?		
A. 1970	B. 1980	C. 1990	D. 1995		
Q10. Which state has the	highest percenta	age of people below th	ne poverty line?		
A. Bihar	B. Odisha	C. Andhra Pradesh	D. Assam		
Q11. Which of the follow					
- ·		C. Productivity	_		
Q12. The – is chosen as a			-		
A. Purchasing power	B. Knowledge	C. Vaccination level	D. Life expectancy		

PA-II/GEO-XII/SET-I Page 2 of 10

Q13. Identify the region where primitive s	subsistence agricultur	e is known as Milpa'.
A. North eastern states of India	B. Central America	
C. Indonesia	D. Malaysia	
Q14 The average density of population of	India (2011) is per kı	n.
A. 216 B. 382	C. 221	D. 324
Q15. Which of these states are correctly ar	ranged in terms of gi	round water utilization
(high to low)?		
A. Kerala, Punjab, Uttar Pradesh	B. Punjab, Uttar Prad	esh, Kerala
C. Kerala, Uttar Pradesh, Punjab	D. Punjab, Kerala, Ut	ttar Pradesh
Q16. Which of the following are the main of	_	Kranti Abhiyan
1. Water conservation and artificial rechar	·ge	
2.Creating mass awareness		
3.Reducing ground water pollution		
A. 1 and 2 B. 1, 2, and 3		D. 1 and 3
Q17. Which of the following steps can be t	aken to improve the	level of Human
Development?		
· · · · · · · · · · · · · · · · · · ·	B. Providing Health fa	acilities
\mathcal{E}	D. All of the above	
Q18Due to which reason were Mediterra	anean regions among	the most favorable
places to live since human history?		
A. Fertile soil	B. Industrial Develop	ment
C. Transport facilities	D. pleasant climate	
Q19. Which of these are the characteristics		
1. They are formed by fragmentation of a		
2. The land owning dominant community village.		ortion of the main
3. They are found in lower portions of mo	untain slopes.	
Codes		
	C. 2 and 3	D. 1 and 3
Q20. Which one of the following groups of		_
their ranks in terms of population dist	·	1)?
A. Karnataka ,Andhra pradesh, Tamil nac	· ·	
B. Uttar Pradesh, Maharastra, Bihar, West	•	
C. Maharastra, Tamil nadu, Uttar Pradesh		
D. Uttar Pradesh ,West Bengal ,Bihar, Ra	<i>5</i>	
Q21. The act of leaving one's own country to		-
•	C. Internal-migration	
Q22.Which pillar of Human Development	stresses on opportun	ittles for future
Generations?	C D	D. C4-:1-:1:4
A. Empowerment B. Equity	C. Productivity	•
Q23. Which of the following is an example		
A. Pushkar B. Pilani	C. Jodhpur	D. Katni

PA-II/GEO-XII/SET-I Page 3 of 10

Q24. Which region is famous for the cultivation of tulip flowers which are exported all over the world

A. Denmark

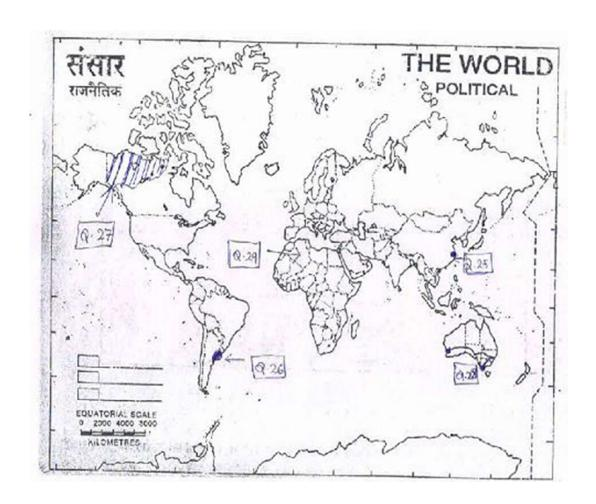
B. India

C. Netherland

D. Spain

SECTION-B

Section – B consists of 24 questions. Attempt any 20 questions from this section. The first attempted 20 questions would be evaluated. Question No. 25-29 are based on Map which are mandatory to attempt.



Q25. Which one of the following is a mega city?

A. Tokyo

B. Sahnghai

C. Sao Paulo

D. Canton

Q26. Which one of the following is a region of Extensive commercial grain farming?

A. Pampas

B. Prairies

C. Downs

D. Velds

Q27. Which one of the following is a region of North America practicing subsistence gathering?

A. Great Lake

B. Prairies

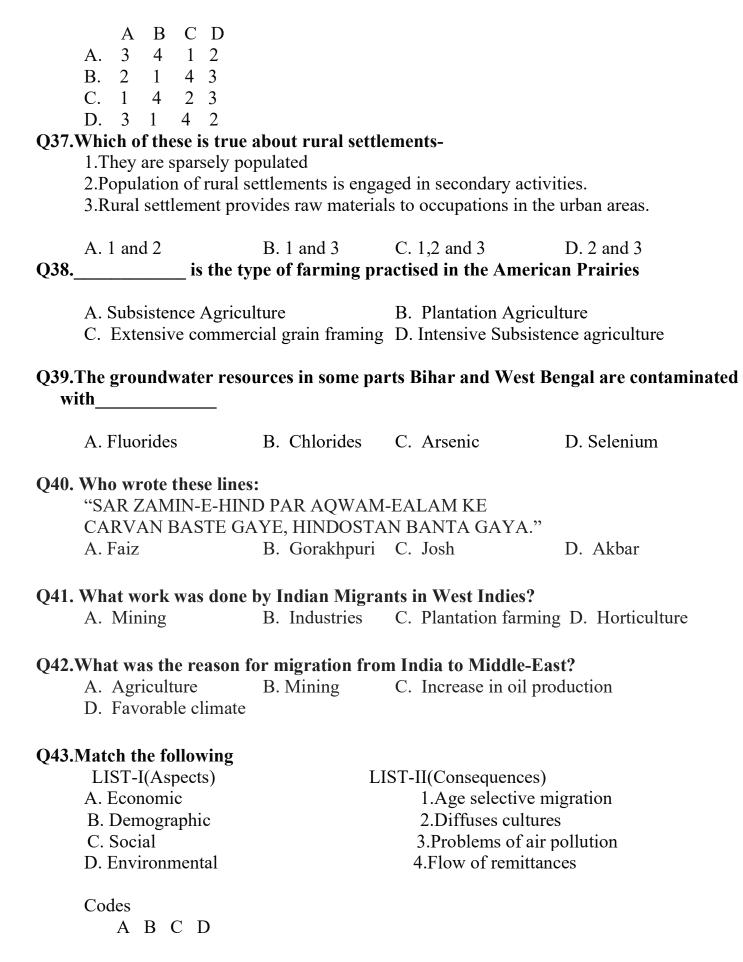
C. North Canada

D. Mexico

Q28. Which of the following	terminal station	s connect Trans-Au	stralian Railway?	
A. Perth and Sydney		B. Perth and Melbourne		
C. Halifax and Montre	al	D. Calgary and Van	ncouver	
Q29. Choose the country with	th the largest Ge	ographical area on t	the African Continent.	
A. Algeria	B. Sudan	C. Egypt	D. South Africa	
Question number 30-48(Att	tempt any 15)			
Q30. What type of rural set	tlements are mo	st commonly found i	in the Northern plains of	
India?				
A. Clustered	-	_		
Q31.Match the following pa		d choose the correct	answer.	
List I(type) L	ist II(town)			
A. Industrial town				
B. Satellite town				
C. Tourist town				
D. Cultural town	4.Ghazibad			
A B C D				
A. 2 4 1 3				
B. 3 1 4 2				
C. 3 2 1 4				
D. 4 2 1 3				
D. 4 2 1 3	•			
D. 4 2 1 3 Q32. The Human Poverty I				
D. 4 2 1 3 Q32. The Human Poverty In A. Attainments	B. Shortfall	C. awareness	D. decline	
D. 4 2 1 3 Q32. The Human Poverty In A. Attainments Q33.Who among the follows	B. Shortfall	C. awareness	D. decline	
D. 4 2 1 3 Q32. The Human Poverty In A. Attainments Q33.Who among the followin Human Geography	B. Shortfall	C. awareness cept of 'Traffic Sign	D. decline	
D. 4 2 1 3 Q32. The Human Poverty In A. Attainments Q33.Who among the followin Human Geography A. Ratzel	B. Shortfall ing gave the con	C. awareness cept of 'Traffic Sign B. Ellen C Semple	D. decline	
D. 4 2 1 3 Q32. The Human Poverty In A. Attainments Q33.Who among the followin Human Geography A. Ratzel C. Paul Vidal de la Blach	B. Shortfall ing gave the cond	C. awareness cept of 'Traffic Sign B. Ellen C Semple D. Griffith Taylor	D. decline al Lights' in his approach	
D. 4 2 1 3 Q32. The Human Poverty In A. Attainments Q33.Who among the followin Human Geography A. Ratzel C. Paul Vidal de la Blach Q34.Which type of farming	B. Shortfall ing gave the conde	C. awareness cept of 'Traffic Sign B. Ellen C Semple D. Griffith Taylor social ownership of 1	D. decline al Lights' in his approach means of production?	
D. 4 2 1 3 Q32. The Human Poverty In A. Attainments Q33.Who among the followin Human Geography A. Ratzel C. Paul Vidal de la Blach Q34.Which type of farming A. Cooperative farming	B. Shortfall ing gave the conde	C. awareness cept of 'Traffic Sign B. Ellen C Semple D. Griffith Taylor social ownership of I B. Collective farmi	D. decline al Lights' in his approach means of production?	
D. 4 2 1 3 Q32. The Human Poverty In A. Attainments Q33.Who among the followin Human Geography A. Ratzel C. Paul Vidal de la Blach Q34.Which type of farming A. Cooperative farming C. Mixed farming	B. Shortfall ing gave the cond ae is based on the sag	C. awareness cept of 'Traffic Sign B. Ellen C Semple D. Griffith Taylor social ownership of I B. Collective farmin D. Dairy farming	D. decline al Lights' in his approach means of production?	
D. 4 2 1 3 Q32. The Human Poverty In A. Attainments Q33.Who among the followin Human Geography A. Ratzel C. Paul Vidal de la Blach Q34.Which type of farming A. Cooperative farming C. Mixed farming Q35. Human Geography de	B. Shortfall ing gave the condessed is based on the sals with which o	C. awareness cept of 'Traffic Sign B. Ellen C Semple D. Griffith Taylor social ownership of the Collective farming f the following aspects	D. decline al Lights' in his approach means of production? ing cts?	
D. 4 2 1 3 Q32. The Human Poverty In A. Attainments Q33.Who among the followin Human Geography A. Ratzel C. Paul Vidal de la Blach Q34.Which type of farming A. Cooperative farming C. Mixed farming Q35. Human Geography de A. Physical environme	B. Shortfall ing gave the condessed is based on the sals with which o	C. awareness cept of 'Traffic Sign B. Ellen C Semple D. Griffith Taylor social ownership of I B. Collective farmi D. Dairy farming f the following aspects B. Socio-Cultural en	D. decline al Lights' in his approach means of production? ing cts?	
D. 4 2 1 3 Q32. The Human Poverty In A. Attainments Q33.Who among the following in Human Geography A. Ratzel C. Paul Vidal de la Blach Q34.Which type of farming A. Cooperative farming C. Mixed farming Q35. Human Geography de A. Physical environme C. Both (a) and (b)	B. Shortfall ing gave the condessed on the sage als with which on the sage als with which ont	C. awareness cept of 'Traffic Sign B. Ellen C Semple D. Griffith Taylor social ownership of the following aspect of the following aspect of the following of the following of the following aspect of	D. decline al Lights' in his approach means of production? ing cts? nvironment	
D. 4 2 1 3 Q32. The Human Poverty In A. Attainments Q33.Who among the followin Human Geography A. Ratzel C. Paul Vidal de la Blach Q34.Which type of farming A. Cooperative farming C. Mixed farming Q35. Human Geography de A. Physical environme	B. Shortfall ing gave the condessed on the sage als with which on the sage als with which ont	C. awareness cept of 'Traffic Sign B. Ellen C Semple D. Griffith Taylor social ownership of the following aspect of the following aspect of the following of the following of the following aspect of	D. decline al Lights' in his approach means of production? ing cts? nvironment	
D. 4 2 1 3 Q32. The Human Poverty In A. Attainments Q33. Who among the following in Human Geography A. Ratzel C. Paul Vidal de la Blach Q34. Which type of farming A. Cooperative farming C. Mixed farming Q35. Human Geography de A. Physical environme C. Both (a) and (b) Q36. Match the following co	B. Shortfall ing gave the condessed on the sage als with which on the sage als with which ont	C. awareness cept of 'Traffic Sign B. Ellen C Semple D. Griffith Taylor social ownership of the following aspect of the following aspect of the following of the following of the following aspect of	D. decline al Lights' in his approach means of production? ing cts? nvironment n.	
D. 4 2 1 3 Q32. The Human Poverty In A. Attainments Q33. Who among the following in Human Geography A. Ratzel C. Paul Vidal de la Blach Q34. Which type of farming A. Cooperative farming C. Mixed farming Q35. Human Geography de A. Physical environme C. Both (a) and (b) Q36. Match the following co	B. Shortfall ing gave the cond is based on the second seco	C. awareness cept of 'Traffic Sign B. Ellen C Semple D. Griffith Taylor social ownership of a B. Collective farming D. Dairy farming f the following aspect B. Socio-Cultural end D. None of these see the correct option	D. decline al Lights' in his approach means of production? ing ets? nvironment n. List II	
D. 4 2 1 3 Q32. The Human Poverty In A. Attainments Q33. Who among the following in Human Geography A. Ratzel C. Paul Vidal de la Blach Q34. Which type of farming A. Cooperative farming C. Mixed farming Q35. Human Geography de A. Physical environme C. Both (a) and (b) Q36. Match the following co	B. Shortfall ing gave the cond is is based on the sig eals with which ont orrectly and choosed	C. awareness cept of 'Traffic Sign B. Ellen C Semple D. Griffith Taylor social ownership of a B. Collective farming D. Dairy farming f the following aspect B. Socio-Cultural end D. None of these see the correct option	D. decline al Lights' in his approach means of production? ing ets? nvironment List II 1.1986	
D. 4 2 1 3 Q32. The Human Poverty In A. Attainments Q33. Who among the following in Human Geography A. Ratzel C. Paul Vidal de la Blach Q34. Which type of farming A. Cooperative farming C. Mixed farming Q35. Human Geography de A. Physical environme C. Both (a) and (b) Q36. Match the following co List I A. Water(prevention and B. Environment protect)	B. Shortfall ing gave the cond is is based on the sig eals with which ont orrectly and choosed	C. awareness cept of 'Traffic Sign B. Ellen C Semple D. Griffith Taylor social ownership of a B. Collective farming D. Dairy farming f the following aspect B. Socio-Cultural end D. None of these see the correct option	D. decline al Lights' in his approach means of production? ing ets? nvironment List II 1.1986 2.1974	
D. 4 2 1 3 Q32. The Human Poverty In A. Attainments Q33. Who among the following in Human Geography A. Ratzel C. Paul Vidal de la Blach Q34. Which type of farming A. Cooperative farming C. Mixed farming Q35. Human Geography de A. Physical environme C. Both (a) and (b) Q36. Match the following co	B. Shortfall ing gave the cond is based on the second	C. awareness cept of 'Traffic Sign B. Ellen C Semple D. Griffith Taylor social ownership of a B. Collective farming D. Dairy farming f the following aspect B. Socio-Cultural end D. None of these see the correct option	D. decline al Lights' in his approach means of production? ing ets? nvironment List II 1.1986	

PA-II/GEO-XII/SET-I Page 5 of 10

Codes



PA-II/GEO-XII/SET-I Page 6 of 10

- B. 4 1 2 3
- C. 1 2 3 4
- D. 2 4 1 3

Q44. Which stream, female migration is highest?

- A. Rural to Rural
- B. Rural to Urban
- C. Urban to Urban
- D. Urban to Rural

Q45.Complete the table

CLASS	POPULATION SIZE
I	1,00,000 and more
III	(A)
VI	Less than 5000

A. 50,000 – 99,999	B. 20,000 – 49,999
C. 10,000-49,999	D. 5000 – 9,999

O46.Match the following:

Q romatteen the romoving.		
Period	Demographic Characteristics	
A.1901-1921	1.Stagnant population	
B.1951-1981	2.Population Explosion	
C.1981-Present	3.Steady growth of population	
D.1921-1951	4.Decline in growth of population	

	A	В	C	D
A.	1	2	4	3
B.	2	1	3	4
C	4	1	2	3
D	1	2	3	4

Q47.From which neighbouring countries, maximum migrants come to India?

- A. Pakistan
- B. Bangladesh C. Nepal
- D. Sri Lanka

Q48. Which one of the following is the main reason for male migration in India?

- A. Education
- B. Business C. Work and Employment D. Marriage

SECTION-C SOURCE BASED QUESTIONS

Section – C consists of 12 questions. Question No. 49-52 are compulsory to attempt.

Watershed Development in Ralegan Siddhi, Ahmadnagar, Maharashtra: A Case Study

Ralegan Siddhi is a small village in the district of Ahmadnagar, Maharashtra. It has become an example for watershed development throughout the country. In 1975, this village was caught in a web of poverty and illicit liquor trade. The transformation took place when a retired army personnel, settled down in the village and took up the task of watershed development. He convinced villagers about the importance of family planning and voluntary labour; preventing open grazing, felling trees, and liquor prohibition. Voluntary labour was necessary to ensure minimum dependence on the government for financial aids. "It socialized the costs of the projects." explained the activist. Even those who were working outside the village contributed to the development by committing a month's salary every year. Work began with the percolation tank constructed in the village. In 1975, the tank could not hold water. The embankment wall leaked. People voluntarily repaired the embankment. The seven wells below it swelled with water in summer for the first time in the living memory of the people. The people reposed their faith in him and his visions. A youth group called Tarun Mandal was formed. The group worked to ban the dowry system, caste discrimination and untouchability. Liquor distilling units were removed and prohibition imposed. Open grazing was completely banned with a new emphasis on stall-feeding. The cultivation of water-intensive crops like sugarcane was banned. Crops such as pulses, oilseeds and certain cash crops with low water requirements were encouraged. All elections to local bodies began to be held on the basis of consensus. "It made the community leaders complete representatives of the people." A system of Nyay Panchayats (informal courts) were also set up. Since then, no case has been referred to the police. A Rs.22 lakh school building was constructed using only the resources of the village. No donations were taken. Money, if needed, was borrowed and paid back. The villagers took pride in this self-reliance. A new system of sharing labour grew out of this infusion of pride and voluntary spirit. People volunteered to help each other in agricultural operation. Landless labourers also gained employment. Today the village plans to buy land for them in adjoining villages. At present, water is adequate; agriculture is flourishing, though the use of fertilisers and pesticides is very high. The prosperity also brings the question of ability of the present generation to carry on the work after the leader of the movement who declared that, "The process of Ralegan's evolution to an ideal village will not stop. With changing times, people tend to evolve new ways.

Q49.Ralegan Siddhi was facing which problems during 1975?

A. Pollution and degradation

B. Poverty and illegal liquor trade

C. Water deficiency

D Dowry system

Q50. Which of these measures completely transformed the village?

A. Rainwater harvesting

B. Afforestation

PA-II/GEO-XII/SET-I Page 8 of 10

- C. Watershed development
- D. Nyay panchayat
- Q51.Due to the transformation of Relegan Siddhi, Which of these benefits were observed?
 - A. Self reliance

- B. Water Conservation
- C. Removal of social evils
- D. All of the above
- Q52. Tarun Mandal was formed for which of these purposes?
 - A. Environmental transformation
- B. Political transformation

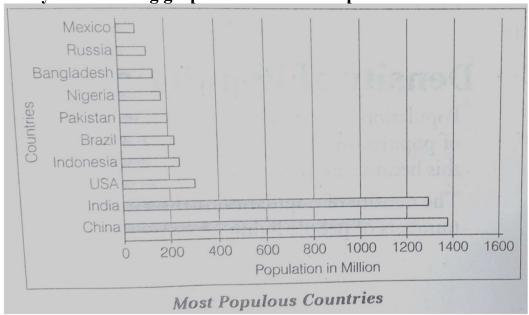
C. Social transformation

D. Economic transformation

GRAPH BASED QUESTION

Attempt any THREE from Question No. 53-56.

Study the following graph and answer the questions that follow.



- Q53.Out of the 10 most populous countries of the world ,how many are located in Asia?
 - A. Seven
- B. Six
- C. Four

D. Five

- Q54. Which factors affect population distribution
 - A. Climate
- B. Landforms C. Soil

- D. All of these
- Q55. The fifth most populous country is located in which continent?
 - A. North America
- B. South America C. Africa

D. Europe

- 56. Density of Population can be calculated by
 - A) Area Population
- B)Area x population
- $C)\frac{Population}{Area}$
- D)Land size x Population

PA-II/GEO-XII/SET-I Page 9 of 10

DATA BASED QUESTION Attempt any THREE from Question No. 57-60.

Study the table carefully and answer the questions that follow.

Religious communities of India,2011

Religious Groups	2011	
	Population (in millions)	%of Total
Hindus	966.3	79.8
Muslims	172.2	14.2
Christians	27.8	2.3
Sikhs	20.8	1.7
Buddhists	8.4	0.7
Jains	4.5	0.4
Other religions and persuasions	7.9	0.7
(ORP)		
Religion not stated	2.9	0.2

Q57.Which religious com	munity forms the	largest minority in 1	India?	
A. Christians	B. Sikhs	C. Buddhists	D. Muslims	
Q58. Buddhists are concentrated mainly in urban areas of				
A. Gujrat	B. Maharastra	C. Punjab	D. Goa	
Q59. Hindu religious gro	up does not form a	majority in which	state/union territory	
A. West Bengal		B. Jammu and Kas	hmir	
C. Tripura		D. Haryana		
Q60.Hindus and Muslims together account for what % of India's population?				
A. 91%	B. 98%	C. 94%	D. 85%	

****** ALL THE BEST ********

PA-II/GEO-XII/SET-I Page 10 of 10